
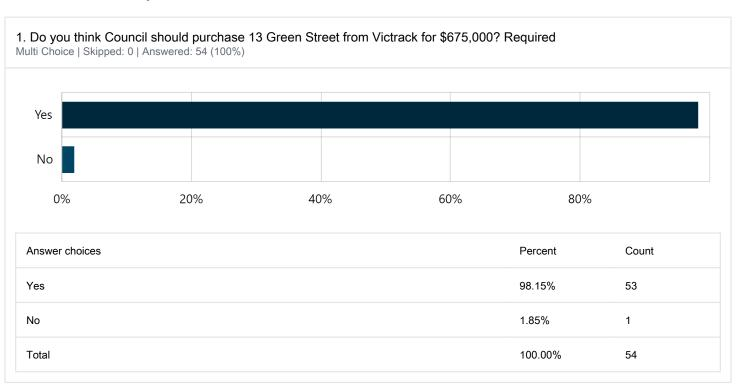
Shaping Yarra Ranges

Report Type: Form Results Summary Date Range: 20-02-2023 - 19-03-2023 Exported: 20-03-2023 08:51:14



Contribution Summary

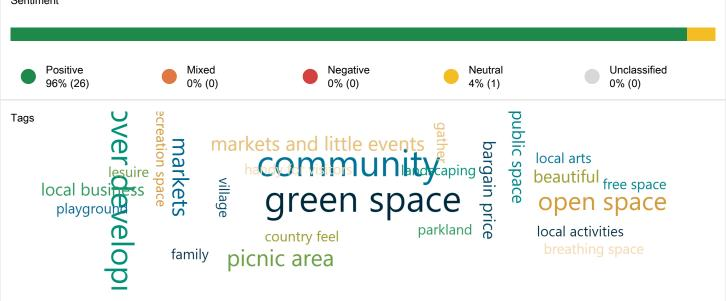




2. Do you have any additional comments about this proposal? (optional)

Long Text | Skipped: 27 | Answered: 27 (50%)

Sentiment



Tag	Percent	Count
green space	37%	10
community	33%	9
over development	26%	7
open space	19%	5
markets	15%	4
picnic area	15%	4
markets and little events	11%	3
public space	7%	2
beautiful	7%	2
bargain price	7%	2
local business	7%	2
handy for visitors	4%	1
local activities	4%	1
local arts	4%	1
landscaping	4%	1
recreation space	4%	1



playground	4%	1
lesuire	4%	1
gather	4%	1
free space	4%	1
country feel	4%	1
village	4%	1
parkland	4%	1
breathing space	4%	1
family	4%	1

Featured Contributions

The additional green space in the middle of the street is a nice environment for the community to meet up and utilise. Contribution 7 of 7 | 14 March 2023

Go for it! What a deal! and a great way to have it as permanent public open space. Would be good for YRC to develop it as a recreation space-picnic tables, picnic shelter / gazebo , landscaping, art work/sculptures? It would really compliment Coronation PArk which is now fantastic! Contribution 6 of 7 | 1 March 2023

It would be a shame to have anymore buildings in this area

Contribution 5 of 7 | 28 February 2023

This land should stay as a usable area for the community not be redeveloped under any circumstance.

Contribution 4 of 7 | 27 February 2023

Brilliant! Great outcome for the community/markets etc.

Contribution 3 of 7 | 25 February 2023

Bargain price for a much needed bit of open space

Contribution 2 of 7 | 21 February 2023

I think this is the best news I've had for a long time. The land in question is a much-needed "breathing space", and appreciated by stallholders and customers of the Healesville Market. The bright green grass lined by big shady oaks is beautiful and cooling.

Contribution 1 of 7 | 20 February 2023



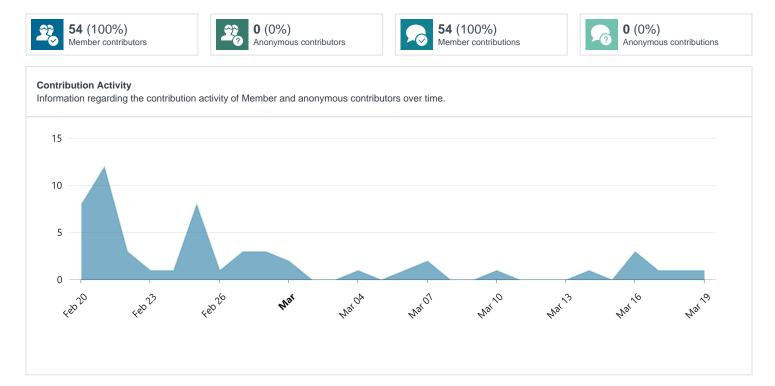
Shaping Yarra Ranges

Report Type: Form Results Overview Date Range: 20-02-2023 - 19-03-2023 Exported: 20-03-2023 08:53:24



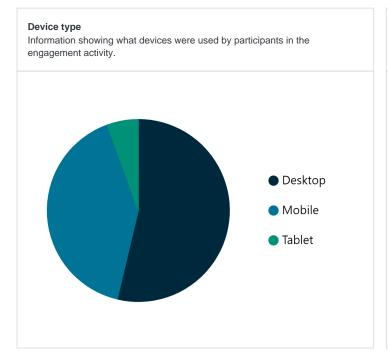
Key Statistics

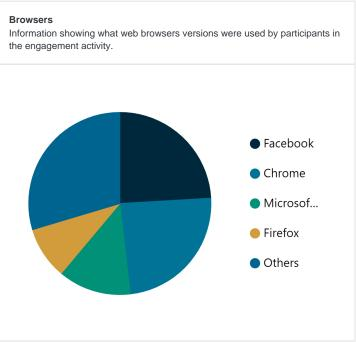
Information regarding the split of contributors and contributions between Members and non-Members.



Technology

Information relating to the types of technology used by your participants in the engagement activity.







Member Demographics

Information regarding the demographic characteristics of the Members who have participated in your engagement activities.

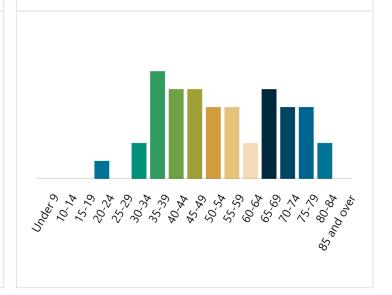
Other identity

Member Gender

Data showing the gender breakdown of Members who have participated in your engagement activities. This graph shows any potential gender bias you may have in your results.

Member Age

Data showing the age distribution of Members who have participated in your engagement activities. This graph shows any potential age bias you may have in your results.

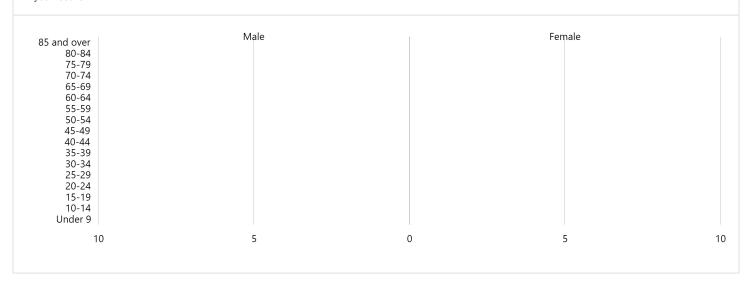


Member Gender by Age

Male

Female

Data showing the age and gender of Members who have participated in your engagement activities. This graph shows any potential gender or age bias you may have in your results.





Member Locations

Information regarding the geographic location (e.g. postcode) of Members who have contributed to your engagement activity.

Member Map Map showing the location of Members who have contributed to your engagement activity. Whittlesea Wind and a state of the contributed to your engagement activity. Whods Point Mattock Yarra Glen 4 Healesville Badger Creek Still Warburton Yarra Junction Tanjil Bren Emerald Gembrook Burnyip State Park

Member Contributions by Location

Information regarding the location of Members who have made contributions in your engagement activity.

Location	Postcode	Contributors	Contributions	
Chum Creek	3777	34	34	76%
Tarrawarra	3775	4	4	9%
Lilydale	3140	2	2	4%
Chirnside Park	3116	1	1	2%
Kallista	3791	1	1	2%
Mooroolbark	3138	1	1	2%
Seville East	3139	1	1	2%
Tecoma	3160	1	1	2%

Shaping Yarra Ranges

Report Type: Project

Project Name: Proposed purchase of 13 Green Street, Healesville

Date Range: 20-02-2023 - 20-03-2023 Exported: 20-03-2023 08:46:23



Views - The number of times a Visitor views any page on a Site.

Visits - The number of end-user sessions associated with a single Visitor.

Visitors - The number of unique public or end-users to a Site. A Visitor is only counted once, even if they visit a Site several times in one day.

Contributions - The total number of responses or feedback collected through the participation tools.

Contributors - The unique number of Visitors who have left feedback or Contributions on a Site through the participation tools.

Followers - The number of Visitors who have 'subscribed' to a project using the 'Follow' button.

Conversions

Information regarding how well your engagement websites converted Visitors to perform defined key actions.

